

Inspire Policy Making with Territorial Evidence

SPIMA Spatial dynamics and strategic planning in metropolitan areas

Alfredo Corbalan
 Brussels-Capital Region
 Perspective.brussels – Brussels Planning Agency

Dr. Vanya Simeonova
 Wageningen University and Research

Workshop, Brussels – April 2, 2019





Why SPIMA project?

Initiated by 10 cities involved in



EUROCITIES Working Group Metropolitan Areas

EURC

- Working Group created in 2011
- MAIA Study in 2013
- Topic: Metropolitan governance



Metropolisation phenomenom



- Urbanization
- Governance models No "one size fits all"
 - "Ad hoc" solutions

Main research questions

1) What are the **success criteria** for governance and strategic planning at FUA level

→What works better and in which context? In-depth studies?

2) How the EU could foster more sustainable metropolitan development

- EU Urban Agenda
- Cohesion policy instruments: ERDF, ITI ...



SPIMA project

Stakeholder cities:


- Lille
- Vienna
- Lyon
- Turin
- Terrassa
- Oslo/Akershus (lead)
- Prague
- Brno
- Zurich
- Brussels

Research Partners:

- Wageningen University and Research (NL)
- Norwegian Institute for Urban Research (NR)
- Metropolitan Research Institute (HU)

Funding:

- EU ESPON
- Duration: 12 months (2017-2018)



6



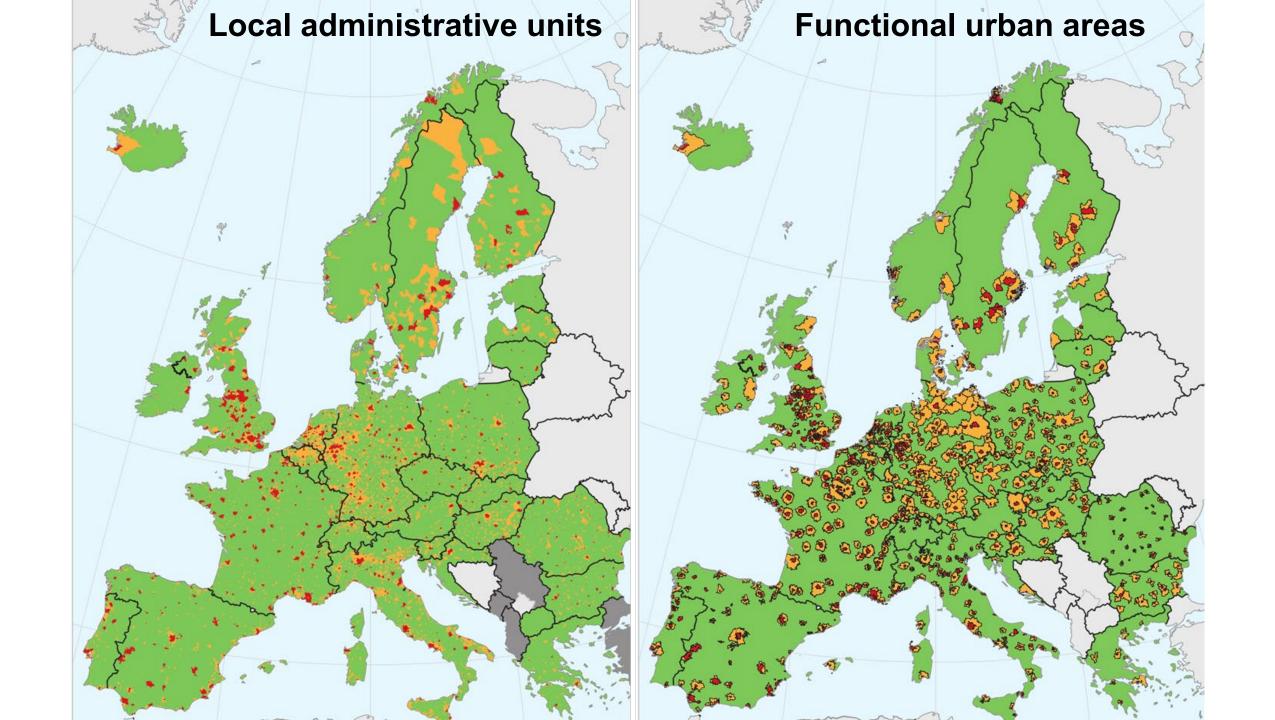
SPIMA research & Key findings



The issue: Metropolitan Development?

- Urban developments across administrative borders: "De facto city" versus "De jure city"
- Traditional spatial planning fragmented across municipalities
- Lack of shared governance at metropolitan scale of planning







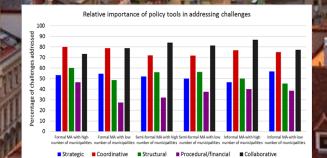
How the traditional planning practices shall respond to the challenges caused by urbanization beyond a single administrative authority?

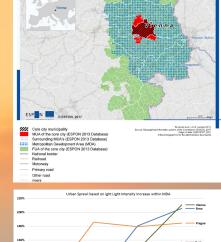


SPIMA framework for a Metropolitan Planning Approach


Definition and delineating of the MAs
Urban trends and spatial dynamics
Current challenges and institutional frameworks
Success factors, incentives and policy tools
Common approach for extrapolation (Typology)
Policy implications

Guidelines and recommendations for cities





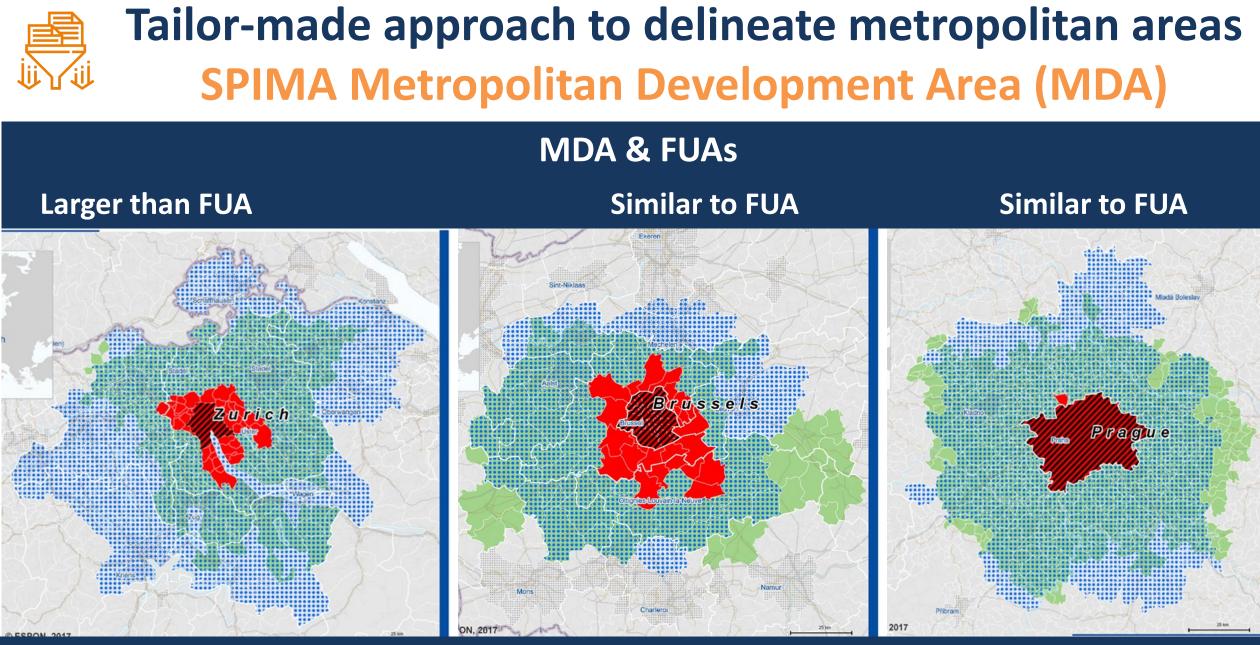






MA definition and scale

- Understanding the territory: where people live, work and commute
- Governance process: Institutional arrangements between administrative bodies (formal/informal, semi-formal..)
- No single definition of a metropolitan area...that matches the urbanization trends, administrative borders, planning practices and perceptions of actors
- Delineations of MAs vary in scale: larger, smaller or similar to their FUAs, inter-regional, regional, inter-municipal etc.



563 (Inter-cantonal)

135 (Inter-regional)



Urban trends and spatial dynamics

Most areas represent polycentric development Increasing urbanization Population growth with exceptions Fragmented population distribution core cities-suburbia Generation of growth poles Fragmented land use patterns Mobility and accessibility not fully efficient Additional data in trends between the MUA, FUA and MDA (LAU2 level) to analyse relevant urban indicators.

Current challenges in Metropolitan governance

51 challenges in 8 categories

Transport: ensuring efficient transport infrastructure Institutional: the need for multilevel collaboration, political commitment and metropolitan governance level Spatial: achieving a shared spatial vision on efficient land use Suburbanization: expansion of urban areas

Affordable housing: provision of housing

Metropolitan areas spatial development challenges

Strategic locations, urban sprawl, jobs and housing, connected suburbs, regional infrastructures, amenities, mobility, environment, local government finance, actors' involvement

Governance of spatial planning

Strategic planning

Statutory planning

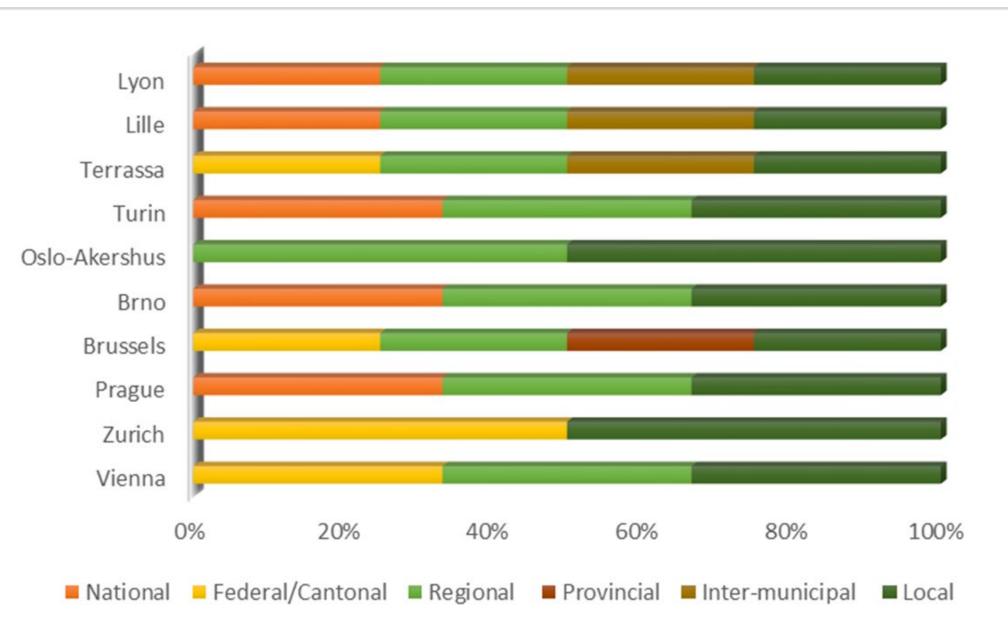
Collaborative planning

Sustainable metropolitan development

- The formal status of the metropolitan area is not critical for effective metropolitan governance
- Recognition and embedment of the MA in the national/regional policy is a key incentive

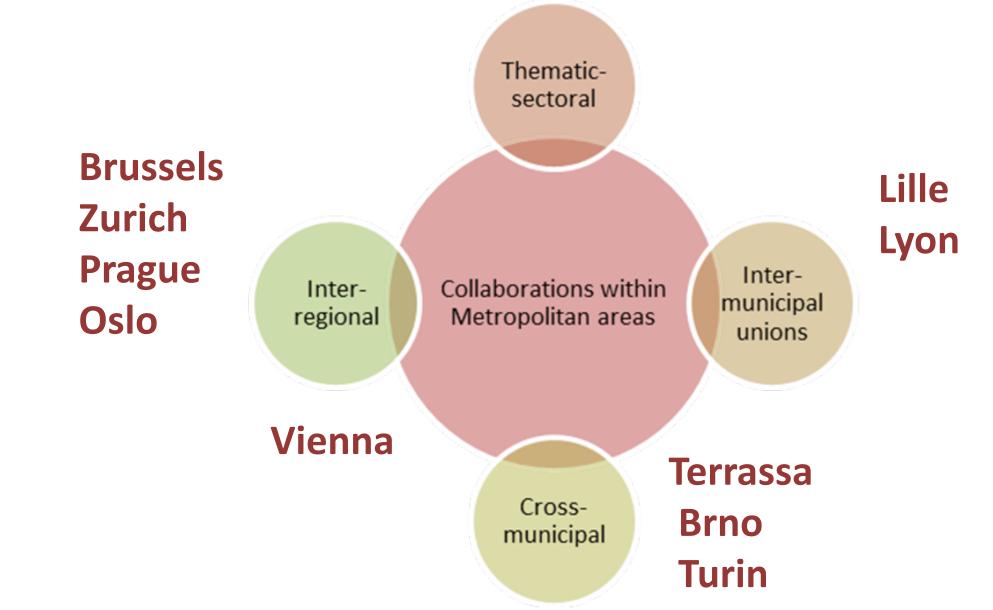
Stakeholder area	Status of the metropolitan area
Vienna	Informal
Zurich	Semi-formal
Prague	Informal
Brussels	Semi-formal
Brno	Informal
Oslo & Akershus	Informal
Turin	Formal
Terrassa	Informal
Lille	Formal
Lyon	Formal

Governmental levels in MA planning





Collaborative arrangements



₩ Key success factors

- Engaging political leaders, gaining commitment support at all governance levels
- Policy framework for MA development
- Funding (national, regional, EU (ITIs)
- Common benefits of collaboration in developments (growth poles & shared services)
- Bottom-up initiatives

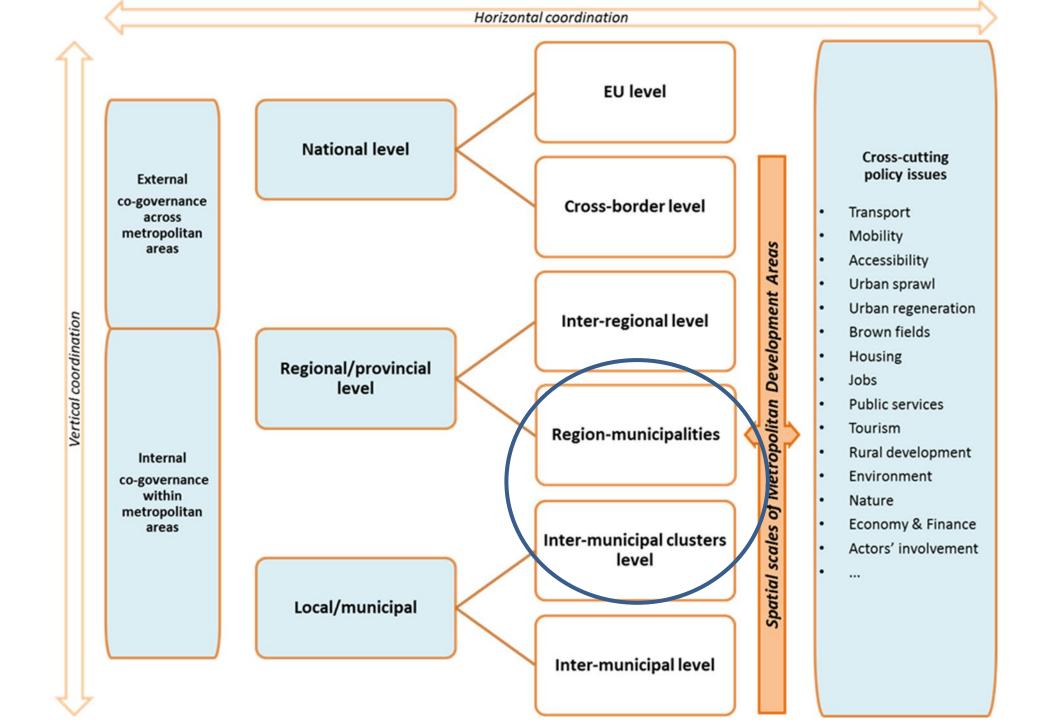


Recommendations and key messages



Future Metropolitan Governance

- MA clusters of administrative & functional areas
- A "problem owner" and recognition of MAs
- Shared vision on strategic plans
- Multilevel collaboration: between governments (vertically) and across policy sectors (horizontally)
- Political representation and legitimacy
- Setting different foci: strategic, statutory and collaborative spatial planning
- EU policy framework for MA



Towards a Metropolitan planning approach

SPIMA Guidelines for policy makers & planners:

Eight "action areas" and policy tools to support planning and governance of metropolitan areas





Current progress in MPA

- In the ten stakeholder areas no consistent metropolitan planning approach: in exceptional cases defined metropolitan area
- Different progress is achieved: legal frameworks and bottom up initiatives.



SPIMA in a nutshell

- Definition of Metropolitan area: MDA delineation
- Metropolitan scale embedded in spatial planning
- Addressing spatial dynamics: urban growth and suburbanization
- Key challenges: transport, multilevel cooperation, shared vision and strategy, lack of political commitment
- Institutional frameworks: formal, semi-formal or informal
- Recommendation: Shared governance allowing interactions between levels of government and policy issues
 - Mix of policy tools to MPA: strategic, coordinative, structural, financial and collaborative.



Recommendations for Brussels Metropolitan area

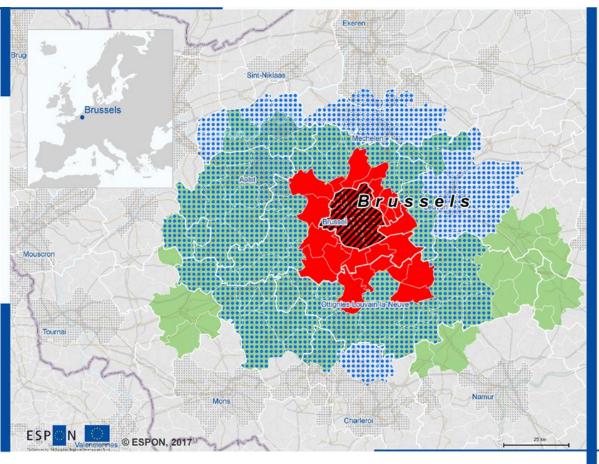
Bussels MA: inter-regional scale (three regions)

Territorial level: LAU2 (version 2011)

EuroGeographics for the administrative boundarie

Origin of data: EUROSTAT, 2011

Source: Geographical information system of the Commission (GISCO), 201



///, Core city municipality

MUA of the core city (ESPON 2013 Database) Surrounding MUA's (ESPON 2013 Database) Metropolitan Development Area (MDA) FUA of the core city (ESPON 2013 Database) National border Railroad Motorway

Primary road

- Other road
- rivers

- Core City administrative area
- **MUA** (Morphological Urban Area)
- = Dense urban space
- FUA (Functional Urban Area)
- = Commuting area
 - **MDA** (Metropolitan Development Area)
- =spatial dynamics of 135 LAUs
 - Communauté Métropolitaine de Bruxelles
- =111 municipalities (94 ZoneRER + 17)

Priorities, issues, opportunities and incentives

Strategic priorities Challenges

Sustainable urban development: better services, environment and economic opportunities

manage population growth and needs

Shared vision to

- Mobility sustainability factor
- Housing: housing affordability

Opportunities and incentives

- The 3 new regional strategic plans
- European funds

Strategic priorities

- Sustainable Development
- Development of new housing areas and affordable housing
- Development of facilities in an userfriendly sustainable and attractive environment
- Development of sectors and services for stimulating jobs, economy and education
- Improving mobility as a sustainability factor for urban development.

Opportunities

- Attractive European capital
- Culture and identity
- Education: schools and universities
- Research and innovation infrastructure
- Favourable businesses environment
- Current bottom-up networks to build upon
- Strategic position of the core urban area

Emergent problems

- Rapid population growth
- Migration to suburbs
- Deprived communities in inner city
- Increase in foreign immigrants
- Insufficient housing (affordable)
- Unbalanced job market
- Air pollution and waste management
- Reduced traffic efficiency
- Insufficient accessibility to suburbs
- Sprawl and inefficient land use
- Market stagnation and unemployment
- Need for political consensus
- Lingual discrepancies among communities

Incentives

- New framework regulation for interregional-metropolitan collaboration
- BCR regional authority is proactive towards MA planning approach and collaboration
- Regional Strategic plan
- Availability of knowledge and expertise
- Access to European institutions and funds
- Participation in European networks
- Active involvement in European projects

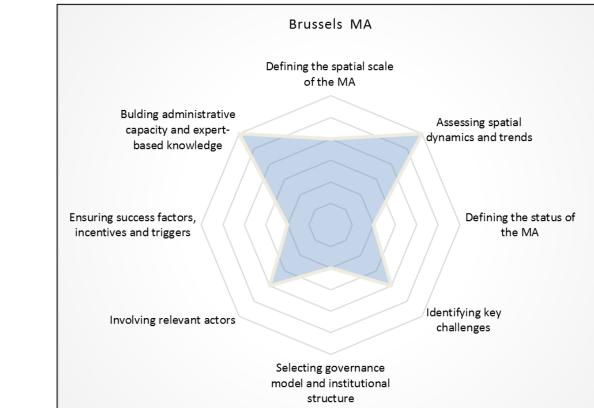
Analysis of Brussels Metropolitan Area

Recommendations

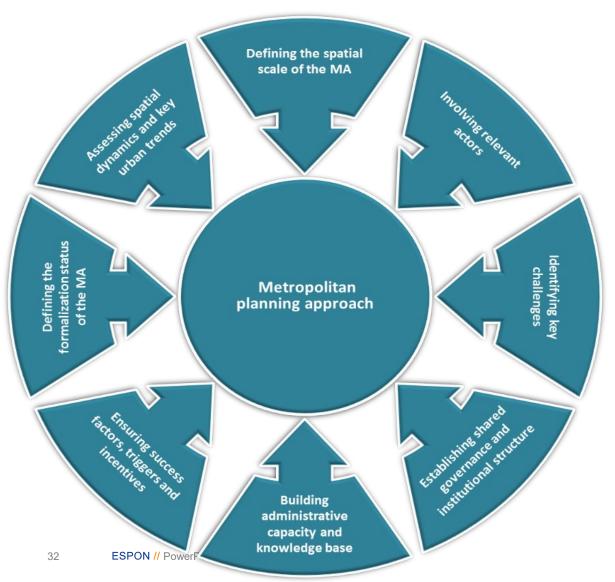
- Developing shared governance between regional and local authorities
- Further define the MA status
- Create pre-conditions for long term collaboration at inter-regional level:
 - Bottom up initiatives to create common benefits
 - Gaining political commitment
 - Enhancing the role of strategic planning

Policy tools

- Fostering cooperation: 3 Regions
- Clear coordination process
- Developing inter-regional institutional framework for MPA



Workshop discussions Applying the SPIMA guidelines



2 parallelle discussies:

Vraag: Hoe kan de planning en het bestuur van het grootstedelijk gebied van Brussel verbeterd worden?

a) UITDAGINGEN bij het plannen van het grootstedelijk gebied

Moderator: Jan Zaman, Departement Omgeving Bruno Bianchet, ESPON Belgian Contact Point

b) GOVERNANCE van het grootstedelijk gebied:

Moderator: Alfredo Corbalan, perspective.brussels , Anneloes Van Noordt, Departement Omgeving SPIMA Report and Guidelines https://www.espon.eu/metropolitan-areas

Thank you / Merci / Dank u

Vanya SIMEONOVA Wageningen University and Research

Alfredo CORBALAN, Expert EU, international and interregional Affairs perspective.brussels- Brussels Planning Agency